

# CAMINO Long Sault Logistic Village Visioning Prepared By Urbantypology

## **Table of Contents**

Case Studies Long Sault Site Context The Vision Site Analysis Concept Plan ROW Cross Section

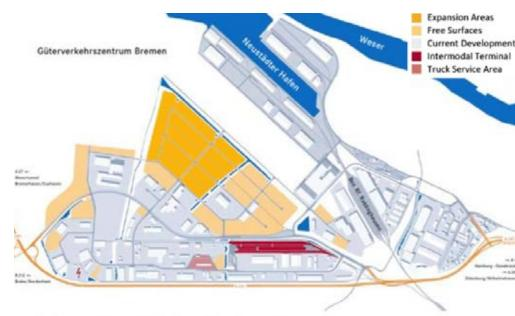
### 3 6 10 11 18 27 28

Long Sault Logistic Village

1

#### **Case Study** Key Take Away



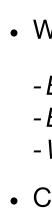


#### **Interportal Bologna SPA**

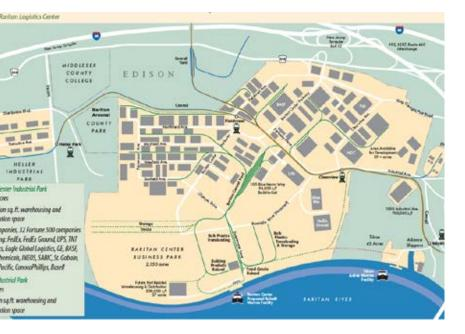
- Elevated Landscape
  - Tree lines along Streets / Roads
  - Central Open Space
  - Round abouts
- Green Technology
- Use of permeable parking areas
- Mixed land uses

#### **GVZ** Bermen

- Walkability
- Pedestrian Pathways
- Special Pathway Pavement
- More Natural Features



saft wan



#### **Raritan Center**

#### • Well Defined Gateway

- Entrance Feature - Boulevarded Streets with Island - Well maintained Landscape

• Community Park


#### Case Study Interportal Bologna SPA, Palazzina Doganale, Interporto, 40010 Bentivoglio BO, Italy



#### Case Study GVZ Bermen, Ludwig-Erhard-Straße 15, 28197 Bremen, Germany



#### Case Study Raritan Center, Raritan Center Pkwy, Edison, NJ 08837, USA






Long Sault was a rapid in the St. Lawrence River upstream and west of Cornwall, Ontario. Sault is the archaic spelling of the French word saut, meaning rapids.


The Long Sault created a navigation barrier along the river for much of its history, motivating the construction of the Moses-Saunders Power Dam, part of the St. Lawrence Seaway, in the 1950s as the size of ships and the volume of shipping traffic along the river began to exceed the capacity of the area's canal locks.


The construction required the flooding of a large swath of land near the rapids to facilitate a hydroelectric dam and to make the rapids area more navigable. The flooded region includes Ontario's Lost Villages.

The Long Sault Parkway takes its name from the rapids.



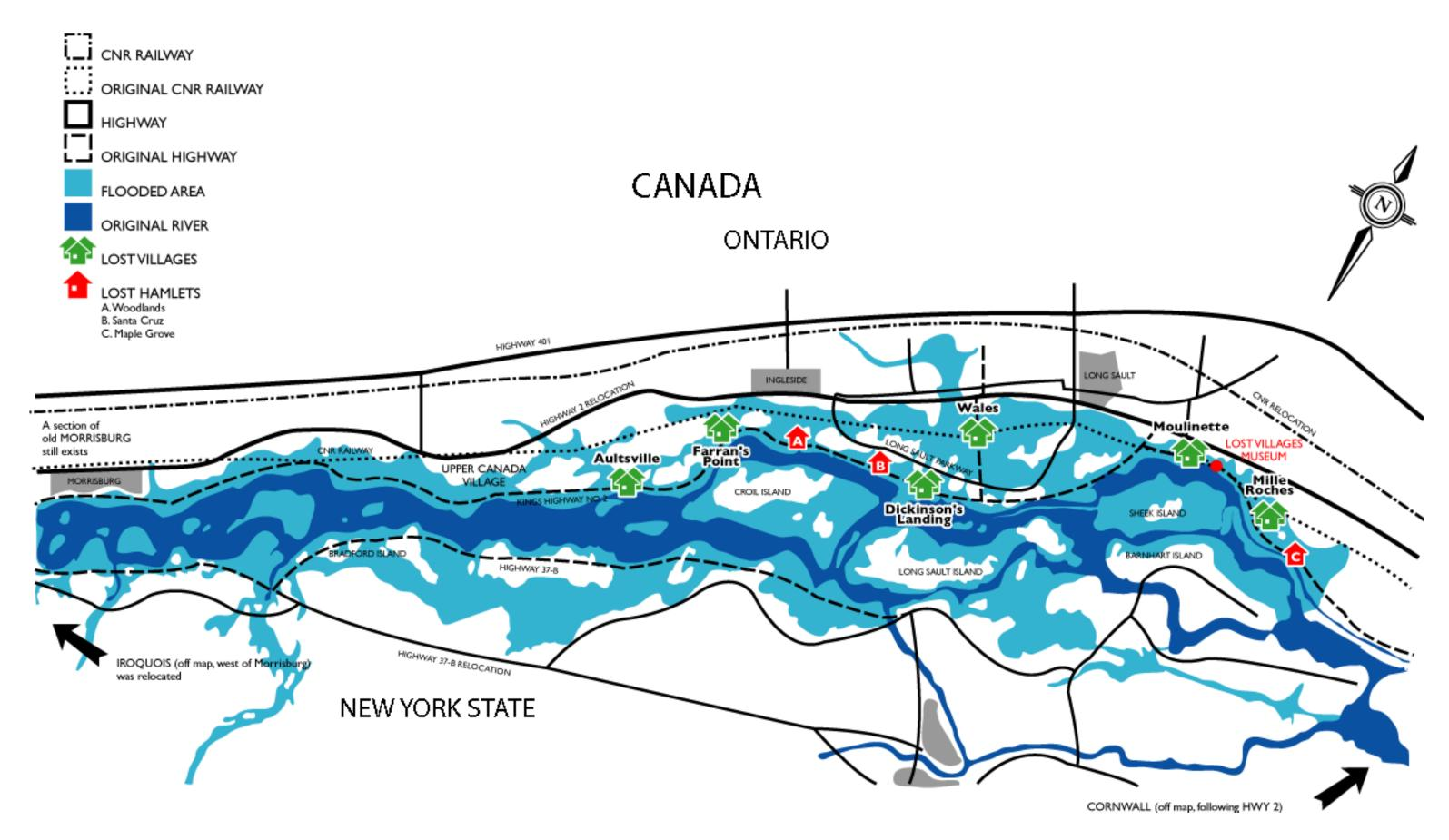












#### Site Context

Windfall Rd

County Road 18

County Poad 12

CountyRoad's

CountyPost Employment Site - 676 Acres Existing CN Railway Tracks

Long Sault

inette Road

Ingleside

HWY 401

Long Sault Pkwy

St. Lawrence River

#### Hwy 401

Cornwall

#### The Vision | Quality of Life





#### The Vision | Sense of Long Sault





#### The Vision | Innovation and Rail






#### The Vision | Character and Place






#### The Vision | Prioritizing Sustainability





#### The Vision | Integration and Identity





#### The Vision | Integration and Identity





#### **Site Analysis**

Nindfall R

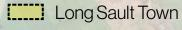
Moulinette Road

Employment Site - 676 Acres

CountyRoad

aterfront Trail

#### LEGEND



Long Sault Employment

Employment Site Road

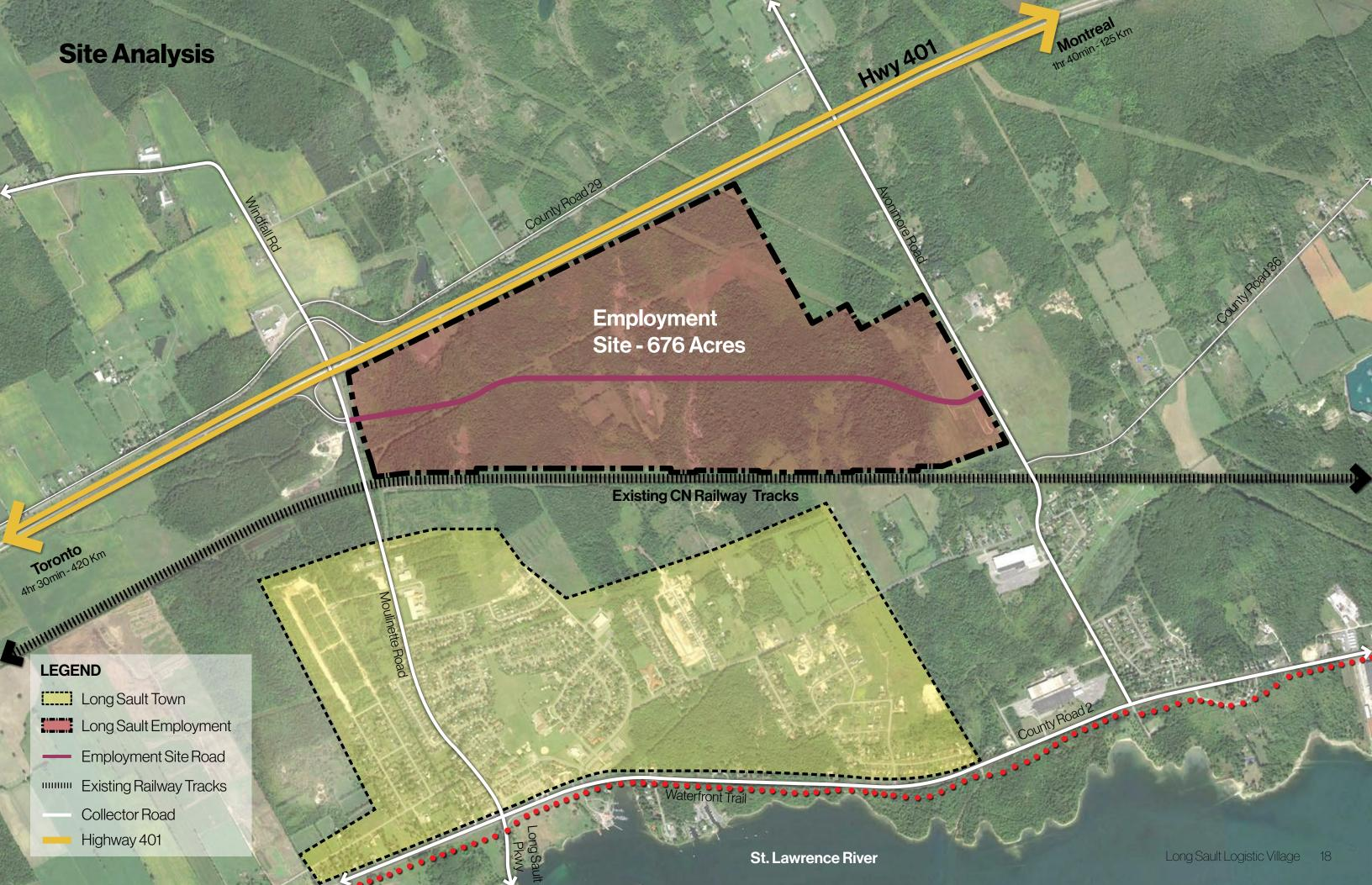
Existing Railway Tracks

Collector Road

Highway 401

St. Lawrence River

HWY 4.01



#### Site Analysis | Frontage

Torionio Mariana Maria

Naterfront Trail




Moulinette Road (522.70m) Avonmore Road (823.70m)

3 Highway 401 (2095.00m)

St. Lawrence River

HWY 401



#### Site Analysis | Intersections and Gateways


Torionio Mariana Maria

Naterfront Trail

Major Intersection and Gateway Gateway

St. Lawrence River

Hwy 401



#### Site Analysis | Site Visibility

Toronto Ar 30m Azoka Million A

Naterfront Trail



St. Lawrence River

HWY 401



#### Site Analysis | Community Impact

Toronto Am<sup>200Km</sup> A<sup>20Km</sup> Existing CN Railway Tracks

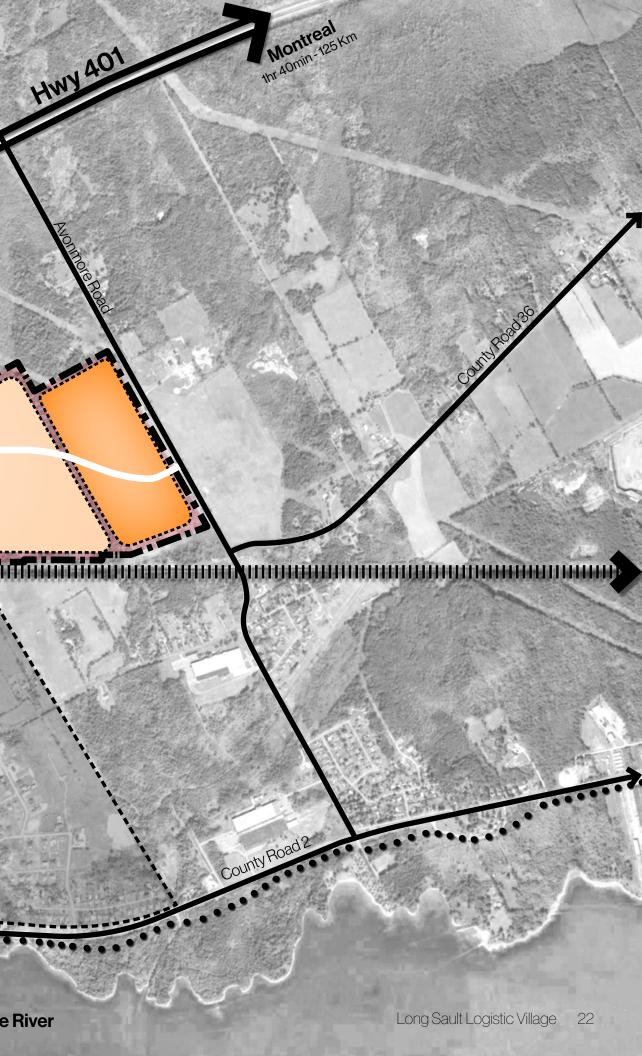
Naterfront Trail

High Community Impact ·....)

: Low Community Impact

St. Lawrence River

HWY 401



#### Site Analysis | Community Beautification

Naterfront Trail

Major Gateway Treatment

 $\square$ 

Minor Gateway Treatment


High Order Uses & Architecture Standards

K ....

High Order Landscape Treatment

St. Lawrence River

Hwy 401



#### Site Analysis | Trail Connection

Toronto An 200m A20 Km An 200m A20 Km

Waterfront Trail

Township of South Stormont

( )

Major Location Along Trail
Proposed Bicycle Trail
Existing Waterfront Trail

St. Lawrence River

HWY 401



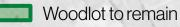
#### Site Analysis | Opportunities and Constraints

Naterfront Trail





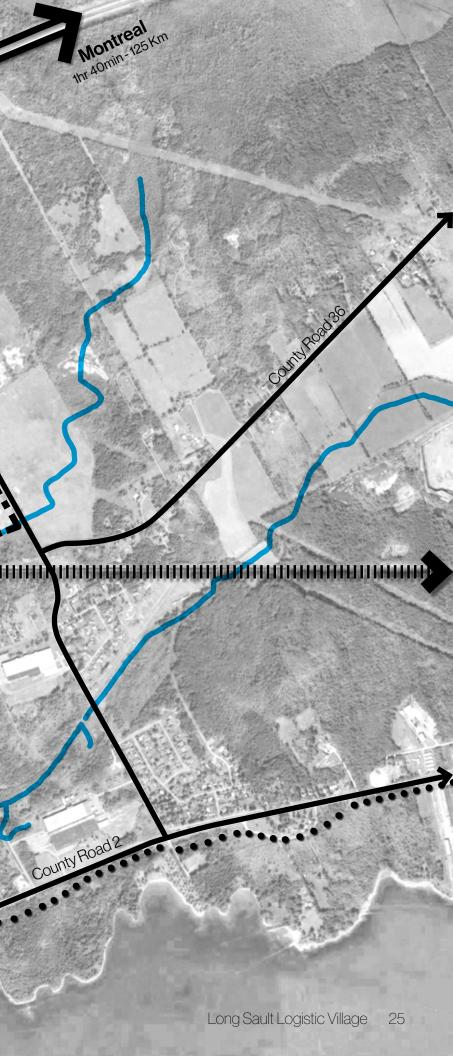
Wetland to remain



Existing water course

St. Lawrence River

HWY 401



#### Site Analysis | Discovery Center

Windfall Rd

Long Sault Pkwy

Hwy 401

Count

Matel

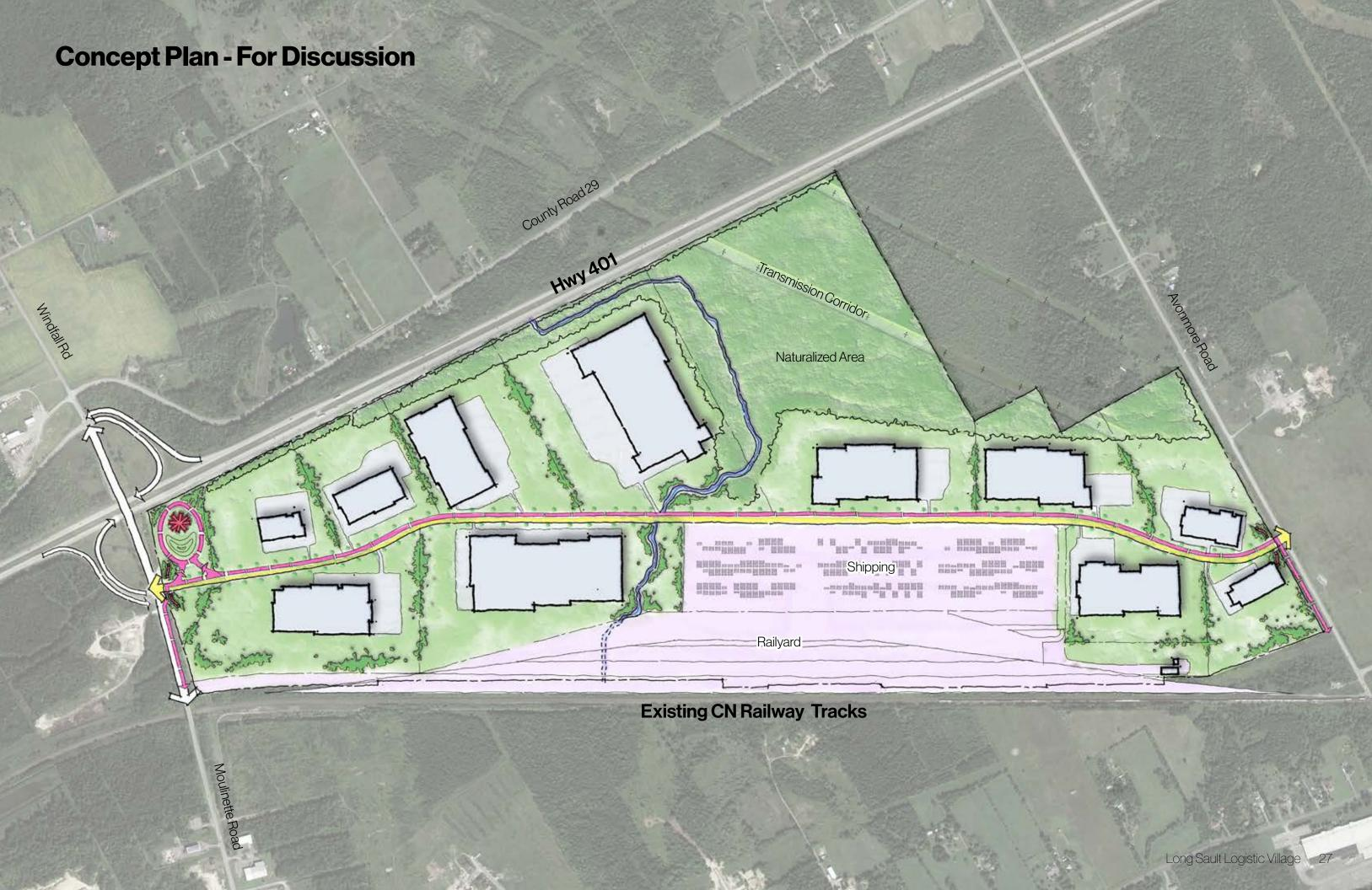
#### 

County Road 2

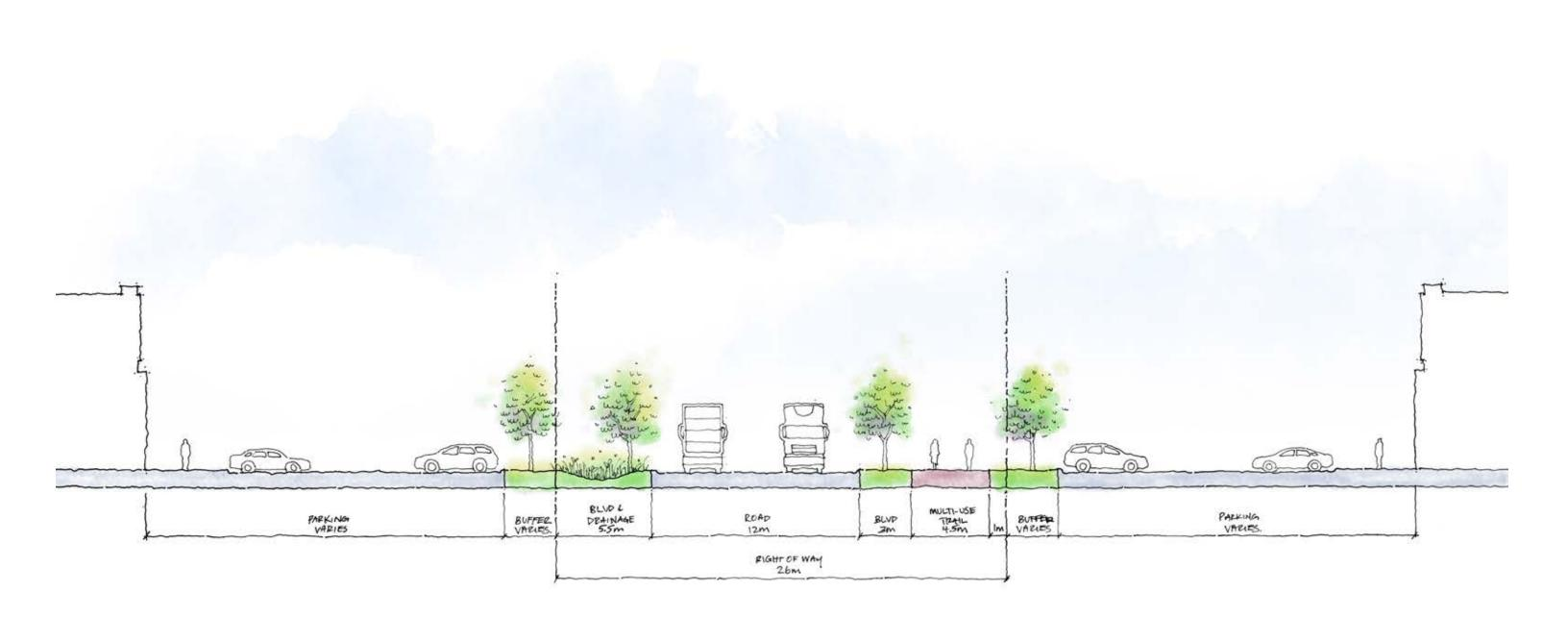
Waterfront Tra



Long Sault Logistic Village 26



#### **Concept Right of Way 26.0m- For Discussion**



# Community centered progress technological industrial economic sustainable cultural innovative local + national

